

Native Fish Conservation & Climate Variability in Southeastern Arizona

Doug Duncan and Gregg Garfin

US Fish & Wildlife Service and University of Arizona



INTRODUCTION

FISH

CLIMATE – *Drought*
Climate change

**INTERSECTION OF CLIMATE & FISH
CONSERVATION**

WHAT'S NEXT?

Plan

Protect

Adapt

Salvage

Monitor

Research



Native fish sites

- **Unsuitable**
 - nonnative fish
 - landowner resistance
- **Unusable**
 - sport fishing
 - degraded water quality
 - other rare aquatic vertebrates



FISH STATUS

- **21 species in southeastern Arizona**
- **16 still occur in the area**
- **4 are extirpated**
- **1 is extinct**

- **13 species listed under the Endangered Species Act**
 - **9 are listed as endangered**
 - **4 as threatened**



© John Rinne



John N. Rinne



John N. Rinne



John N. Rinne



USFWS, Marty Jakle

OTHER NATIVE AQUATIC SPECIES

- **3 ranid frogs**
 - **lowland leopard**
 - **Chiricahua leopard**
 - **Tarahumara**
- **1 salamander**
- **several garter snake species**

THREATS

- **nonindigenous species**
- **habitat loss**
- **reduction in habitat quality**
 - Habitat destruction and the introduction of nonindigenous species are responsible for the decline of 98% of North American fishes listed as endangered, threatened, or of special concern



DROUGHT & CLIMATE CHANGE



DROUGHT

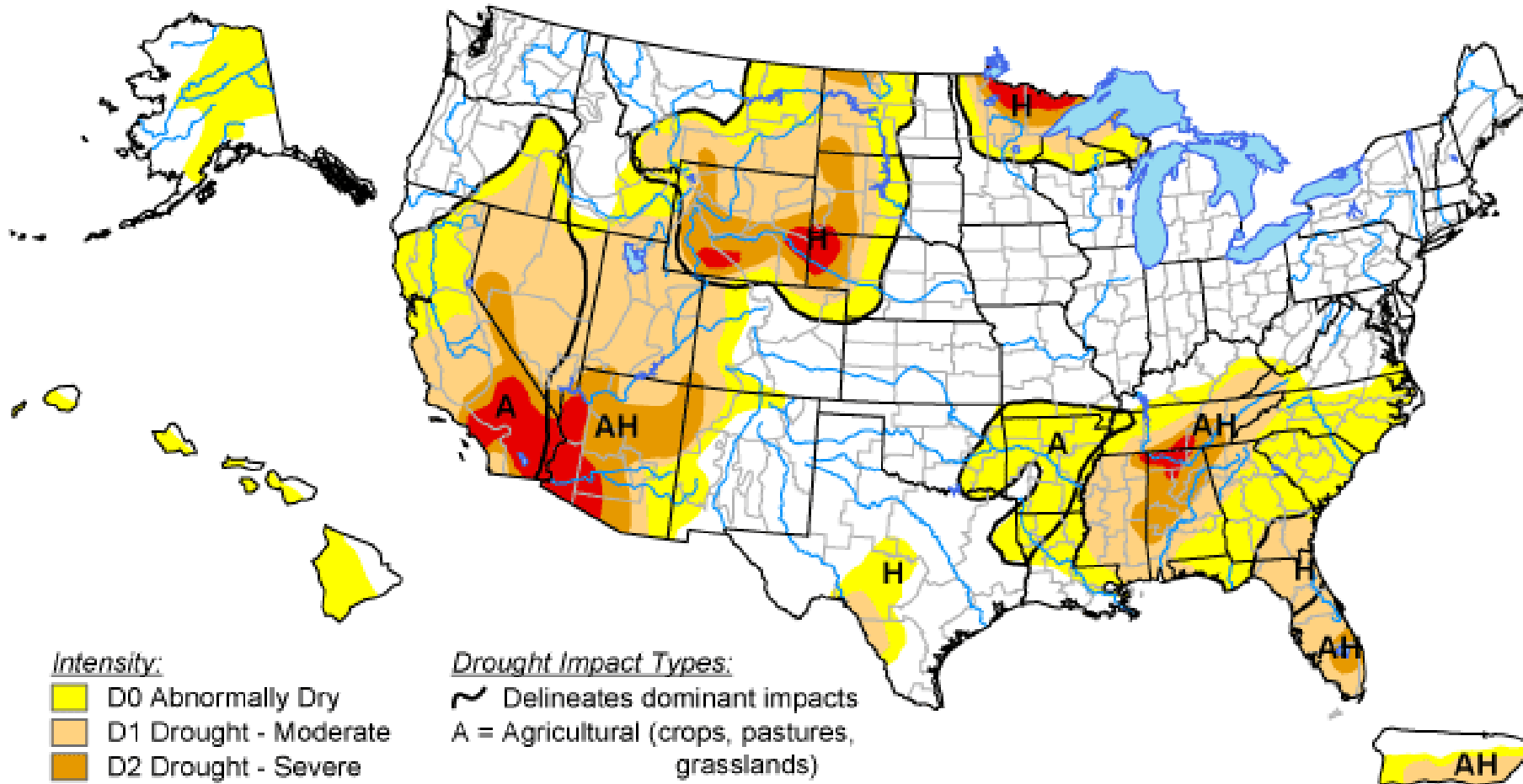
- **Meteorological drought:**
 - the departure of precipitation from the norm
 - the duration of the dry period
 - hydrological
 - agricultural

- **seasonal predictions, for 3-month seasons, 2 weeks in advance**
- **predictions based on statistical & dynamical climate models & insights from past climate**
- **science does not support multi-year or decadal drought predictions**
- **instrumental & paleoclimate records indicate the SW has a history of multi-year and multi-decadal drought**






- **multi-decadal drought is controlled by Pacific Ocean-atmosphere interactions, which effect winter precipitation**
- **persistent Atlantic Ocean circulation is theorized to have a role in multi-decadal drought in the Southwest- particularly summer precipitation**
- **Given multi-decade “regimes” of ocean circulation, and the severity and persistence of the present multi-year drought, there is a fair likelihood that this drought will persist for many more years**

U.S. Drought Monitor


April 3, 2007
Valid 8 a.m. EDT



Intensity:

-  D0 Abnormally Dry
-  D1 Drought - Moderate
-  D2 Drought - Severe
-  D3 Drought - Extreme
-  D4 Drought - Exceptional

Drought Impact Types:

-  Delineates dominant impacts
- A = Agricultural (crops, pastures, grasslands)
- H = Hydrological (water)

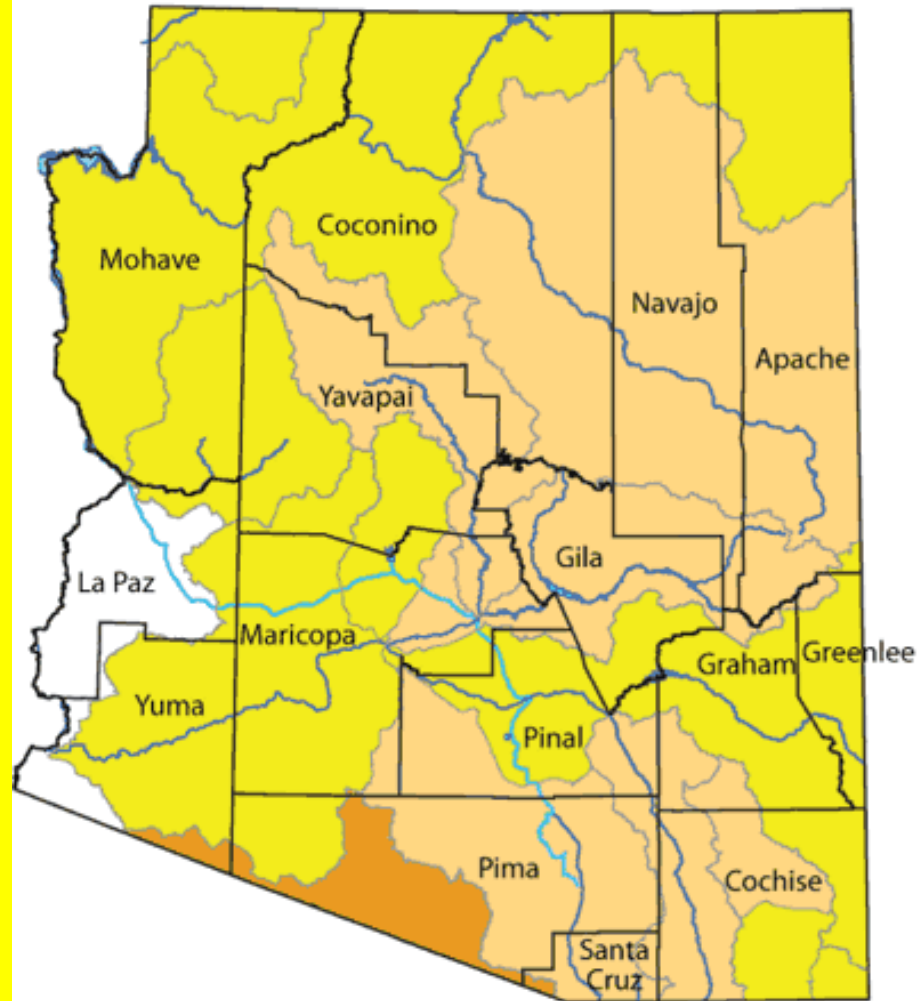
The Drought Monitor focuses on broad-scale conditions. Local conditions may vary. See accompanying text summary for forecast statements.

<http://drought.unl.edu/dm>



Released Thursday, April 5, 2007
Author: Thomas Heddinghaus, CPC/NOAA

Figure 4b. Arizona long-term drought status for February 2007.



Watershed Drought Level

- | | |
|--|---|
|  No Data |  Drought - Moderate |
|  Normal |  Drought - Severe |
|  Abnormally Dry |  Drought - Extreme |

Source: CLIMAS & NRCS

CLIMATE CHANGE

- **climate change scenarios are less certain than drought**
- **virtually all climate change scenarios predict that the American southwest will get warmer during the 21st century**
- **precipitation predictions show a greater range of possibilities, depending on the model and emissions scenario**
- **to maintain the present water balance with warmer temperatures, precipitation will need to increase to keep pace with increased evaporation & transpiration**

CLIMATE CHANGE

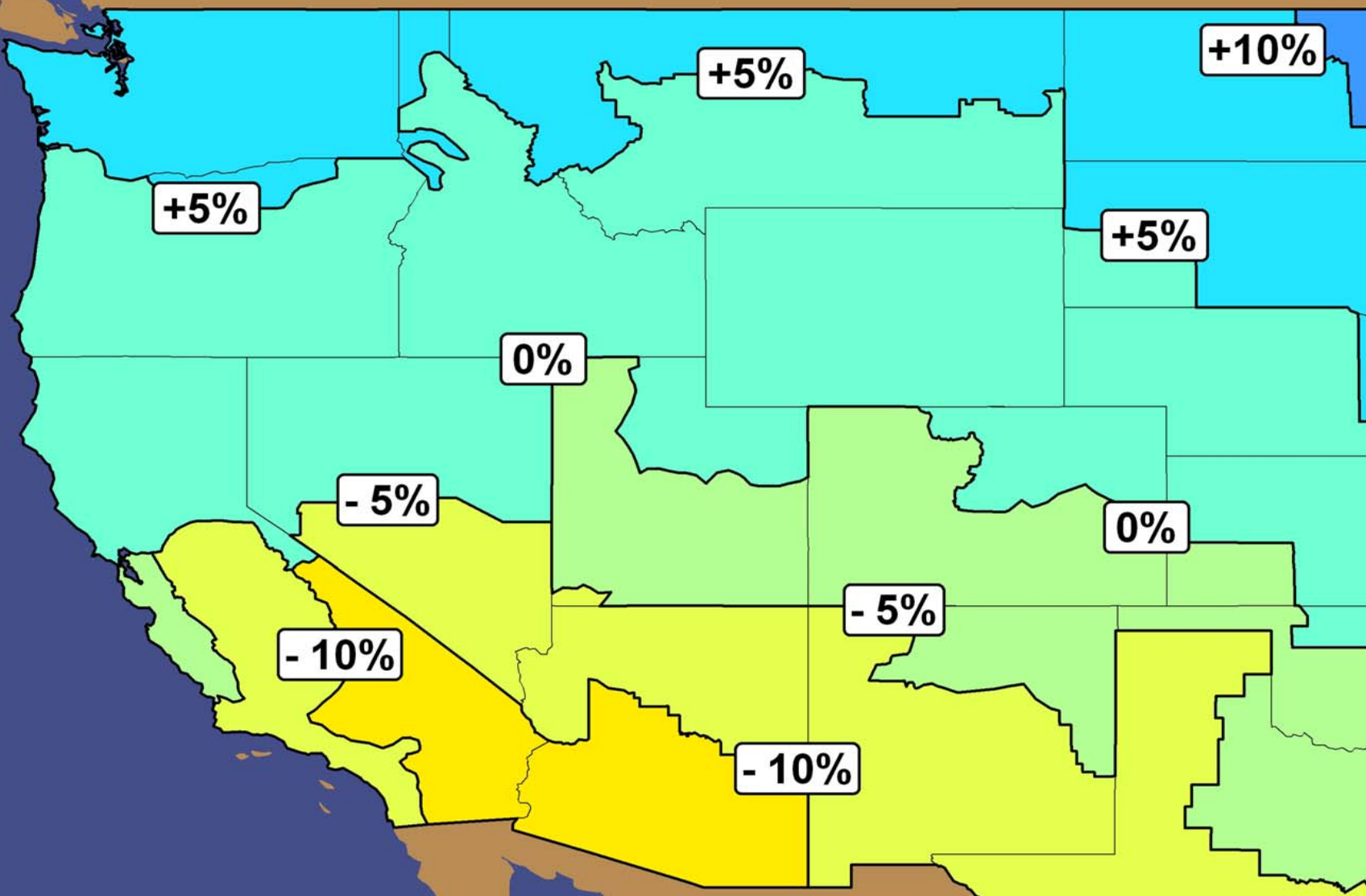
- climate change scenarios are less certain than drought
- virtually all climate change scenarios predict that the American southwest will get warmer during the 21st century
- precipitation predictions show a greater range of possibilities, depending on the model and emissions scenario
- **to maintain the present water balance with warmer temperatures, precipitation would need to increase to keep pace with increased evaporation & transpiration**

KEY PROJECTIONS:

- θ **decreased snowpack** — > rain vs. snow, snowpack accumulation could be shorter, & snowpacks could be smaller
 - θ ironically, due to changes in snow-precipitation characteristics, runoff may decrease even if total precipitation increases
- θ **earlier snowmelt** — > minimum winter & spring temperatures could melt snowpacks sooner, causing peak water flows to occur much sooner than the historical spring & summer peaks
- θ **enhanced hydrologic cycle** - in a warmer world an enhanced hydrologic cycle is expected; flood extremes could be more common causing larger floods; droughts may be more intense, frequent, & longer-lasting

KEY PROJECTIONS:

- θ **Precipitation**: is likely to change in amount and seasonality
- θ **Runoff**: probably will be less
- θ **Less water for in streams** -



Projected Annual Precipitation Changes for 2091-2100

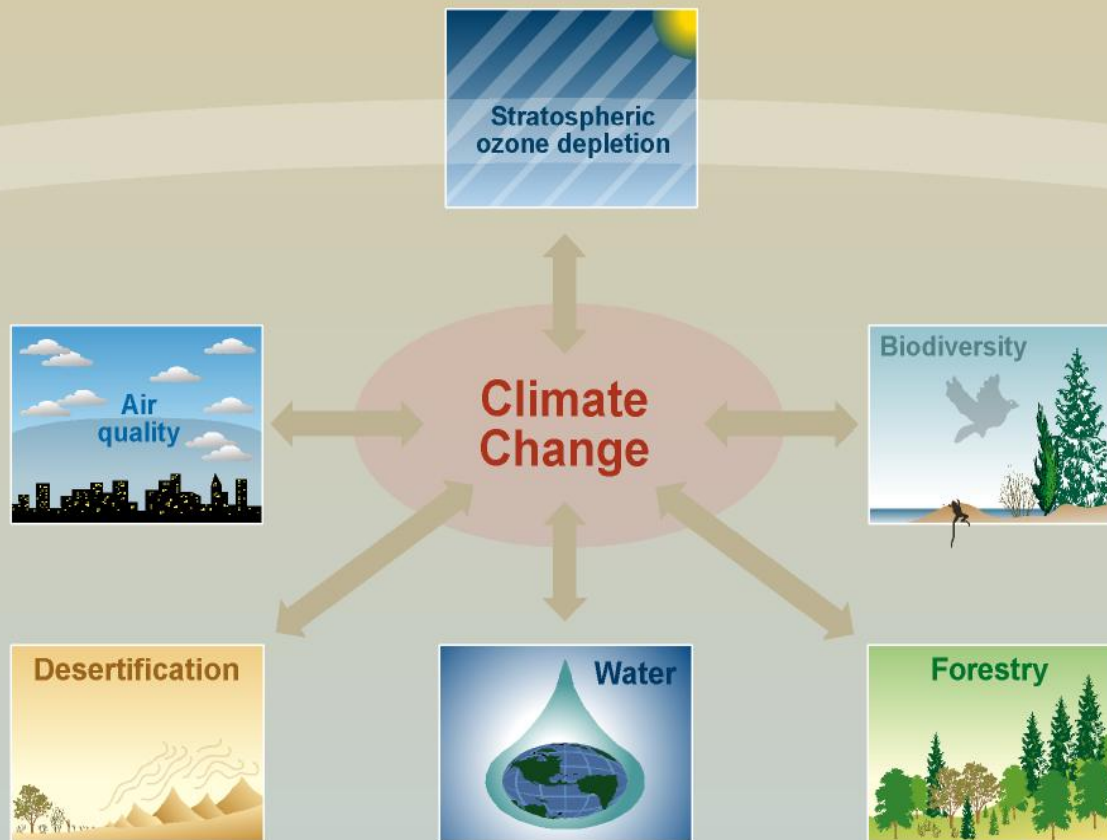
Drawn by JL Weiss, The University of Arizona
Data from Hoerling & Eischeid NOAA ESRL
Changes relative to 1971-2000 averages



IMPACTS

- **Drought and climate change will:**
 - **impact watersheds**
 - **will impact how ecosystems and watersheds function**
 - **these changes will cause a cascade of ecosystem changes**
 - **be hard to predict**
 - **are likely to occur non-linearly**
 - **Interrelated and interdependent**

Linkages between climate change and other environmental issues



SYR - FIGURE 8-1

INTERSECTION OF CLIMATE & FISH

- **drought & climate change, plus historical & continuing threats, will make native fish conservation in SE AZ even more difficult**
- **The impact of site desiccation is obvious**
 - **Less obvious effects can occur with drought & a warmer climate. Sites with reduced streamflow, or ponds or pools with low water could become fishless from reduced DO**
- **We have seen this occur at important natural Gila topminnow sites**



3.20 3.18 3.16 3.14 3.12 3.08 3.06 3.04 3.02 2.98 2.96 2.94 2.92 2.88 2.86 2.84 2.82 2.78 2.76 2.74 2.72 2.68 2.66 2.64 2.62 2.58 2.56 2.54 2.52 2.48 2.46 2.44 2.42 2.38 2.36 2.34 2.32 2.28 2.26 2.24 2.22 2.18 2.16 2.14 2.12 2.08 2.06 2.04 2.02 1.98 1.96 1.94 1.92 1.88 1.86 1.84 1.82 1.78 1.76 1.74 1.72 1.68 1.66 1.64 1.62 1.58 1.56 1.54 1.52 1.48 1.46 1.44 1.42 1.40 1.20 1.00 0.80 0.60 0.50 0.40 0.30 0.20 0.10





DATE 11-03-05
STREAM
Cienega Creek above
SEGMENT or SITE NO.
Gardner Canyon
NOTES



RECOMMENDATIONS

- **Natural resource managers should be informed about climate variability**

RECOMMENDATIONS

- **Natural resource managers should be informed about climate variability**
- **Constructive dialog regarding native fish conservation needs, & drought & climate change**

RECOMMENDATIONS

- **Natural resource managers should be informed about climate variability**
- **Constructive dialog regarding native fish conservation needs & drought & climate change should occur**
- **Conservation planning should address climate variability through adaptive management**

RECOMMENDATIONS

- **Natural resource managers should be informed about climate variability**
- **Constructive dialog regarding native fish conservation needs & drought & climate change should occur**
- **Conservation planning should address climate variability through adaptive management**
- **Complete and implement fish salvage protocol**

RECOMMENDATIONS

- Natural resource managers should be informed about climate variability
- Constructive dialog regarding native fish conservation needs & drought & climate change should occur
- Conservation planning should address climate variability through adaptive management
- Complete and implement fish salvage protocol
- **Important fish populations should be replicated**
 - **Genetic information crucial in determining important populations**

RECOMMENDATIONS

- **agencies should begin work on identifying & creating potential replication sites**
 - captive and wild

RECOMMENDATIONS

- **monitor important aquatic sites & fish populations**

RECOMMENDATIONS

- **monitor important aquatic sites & fish populations**
- **expanded monitoring programs are essential to enhancing drought preparedness for fish conservation**

RECOMMENDATIONS

- **monitor important aquatic sites & fish populations**
- **expanded monitoring programs are essential to enhancing drought preparedness for fish conservation**
- **research on specific impacts of climate variability in southeastern Arizona**

FINALLY

- **uncertainty requires flexibility & adaptive management**
 - **agencies do not have a good track record of effectively implementing adaptive management, but the conservation of native fish and other aquatic vertebrates requires it**

QUESTIONS?



For additional information

Doug: 520-670-6150 x236; Doug_Duncan@fws.gov; 201 N. Bonita, Suite 141, Tucson, AZ 85745

Gregg: 520-622-9016; gmgarfin@u.arizona.edu, 715 N. Park Ave, The University of Arizona, Tucson, AZ 85721

FWS Arizona Office: <http://www.fws.gov/arizonaaes>

CLIMAS: <http://www.ispe.arizona.edu/climas/>